

Cabo Activities

Everything under the sun









Great fishing right off the tip of the Baja



14 top golf clubs, the most of any destination in Mexico









ATV Tours









Whale Migration to the Sea of Cortez











Off road Cabo










Lover's Beach and Divorce Beach







Medano Beach










Santa Maria Bay and Chileno Bay Beach







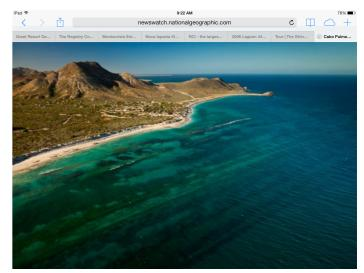


East Cape Escape










Cabo Pulmo National Marine Park



Oasis in the Mountains









Sierra de la Laguna










Water-sports









Under-water sports









Swim with the Dolphins









Surfing







High Adventure









Higher Adrenaline










Relax and unwind



Massage on the beach









Romantic Dinner









Fun Family Dining



Celebrities Own Cabo









Pleasure cruising













Famous Nightlife









Riding tours



Climate data for Cabo San Lucas, Baja California Sur											[hide		
Month		Feb	Mar	Apr	May	Jun	Jul	Aug	Sep	Oct	Nov	Dec	Year
Average high °C (°F)	25.1	26.2	26.7	28.7	30.0	31.6	33.2	33.6	32.8	32.2	28.9	26.4	29.6
	(77.2)	(79.2)	(80.1)	(83.7)	(86)	(88.9)	(91.8)	(92.5)	(91)	(90)	(84)	(79.5)	(85.3)
Daily mean °C (°F)	18.8	19.3	19.9	21.8	23.4	25.3	28.0	28.9	28.1	26.7	23.0	20.3	23.6
	(65.8)	(66.7)	(67.8)	(71.2)	(74.1)	(77.5)	(82.4)	(84)	(82.6)	(80.1)	(73.4)	(68.5)	(74.5)
Average low °C (°F)	12.5	12.5	13.1	14.9	16.7	19.1	22.8	24.2	23.4	21.3	17.0	14.1	17.6
	(54.5)	(54.5)	(55.6)	(58.8)	(62.1)	(66.4)	(73)	(75.6)	(74.1)	(70.3)	(62.6)	(57.4)	(63.7)
Record low °C (°F)	4.5	1.5	1.0	7.0	6.5	10.0	14.0	14.0	18.0	11.0	1.0	5.0	1
	(40.1)	(34.7)	(33.8)	(44.6)	(43.7)	(50)	(57.2)	(57.2)	(64.4)	(51.8)	(33.8)	(41)	(33.8)
Precipitation mm (inches)	12.2	2.0	0.2	0.6	0.2	0.0	13.0	59.2	83.7	37.2	17.5	18.9	244.7
	(0.48)	(0.079)	(0.008)	(0.024)	(0.008)	(0)	(0.512)	(2.331)	(3.295)	(1.465)	(0.689)	(0.744)	(9.634)
Avg. precipitation days (≥ 0.1 mm)	1.1	0.4	0.1	0.0	0.0	0.0	1.1	3.3	3.0	1.4	0.9	1.0	12.3
% humidity	68	65	62	60	61	65	68	70	69	69	71	67	66.3

Source #1: Servicio Meteorologico Nacional^[10]

Average Sea Temperature

Jan	Feb	Mar	Apr	May	Jun	Jul	Aug	Sep	Oct	Nov	Dec
72 °F	70 °F	70 °F	72 °F	73 °F	73 °F	79 °F	82 °F	84 °F	84 °F	81 °F	75 °F
22 °C	21 °C	21 °C	22 °C	23 °C	23 °C	26 °C	28 °C	29 °C	29 °C	27 °C	24 °C

The average yearly rainfall is 9.63 inches or 244.7mm.

Average Temperature 74.5 and cool water temps

Considered by most as the ideal

Baja California Sur

- Drive the loop to La Paz
- 2 hours each way



